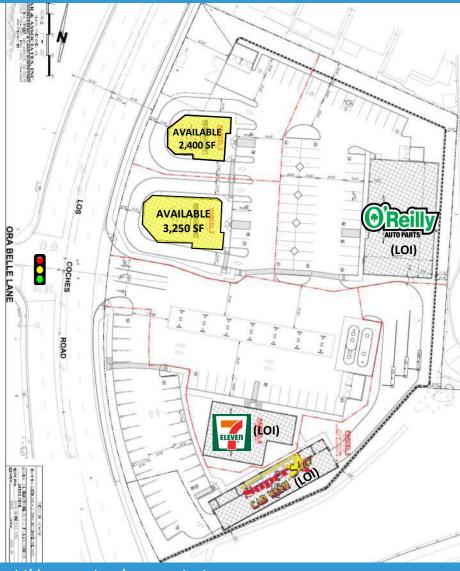


## SITE PLAN



For more information about this property, please contact:



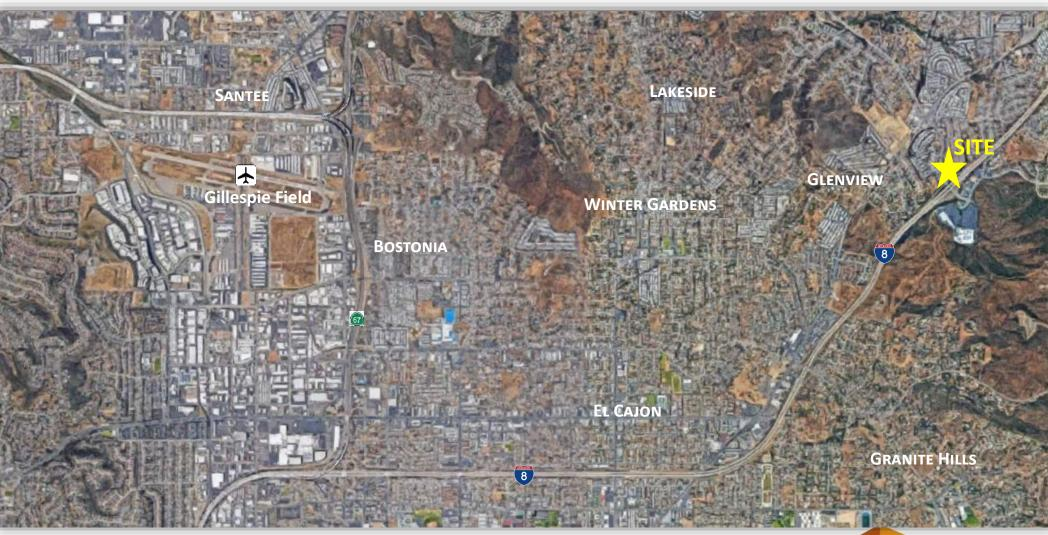
### **MONUMENT SIGN**



For more information about this property, please contact:



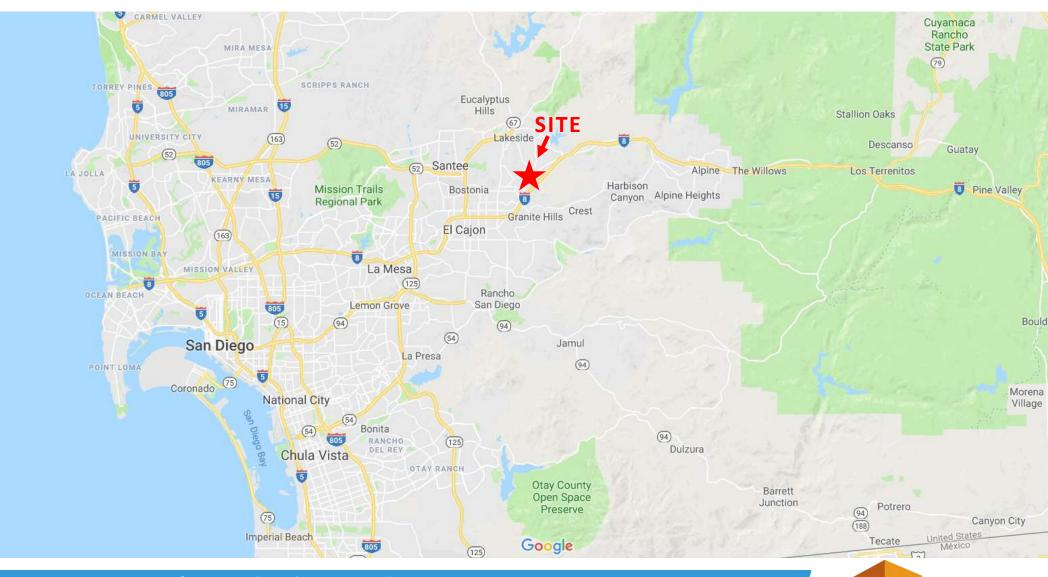
# **AERIAL**



For more information about this property, please contact:



### **REGIONAL MAP**



For more information about this property, please contact:



#### **DEMOGRAPHICS**

#### Los Coches Rd., El Cajon



<b>Population</b>	<u> 1 Mile</u>	3 Miles	5 Miles
2019 Population	9,267	90,322	213,613
2024 Projection	9,426	93,012	220,315



<u>Households</u>				
2019 Households	3,203	31,436	74,587	
2024 Projection	3,257	32,378	76,934	



\$99,857	\$85,438	\$83,339
\$84,114	\$68,679	\$64,680



**Traffic Count** 

I-8 / Los Coches Road: 79,111 ADT (2018)

For more information about this property, please contact:

