Sports Arena/Liberty Station Area For Lease

3045-3054 Rosecrans Street San Diego CA 92110



Anthony Acosta

Associate
Anthony@duhscommercial.com
619.491.0048
CA Lic. # 01900150

Rick Wu

Vice President
Rick@duhscommercial.com
619.491.0826
CA Lic. # 01495421

Austin Dias

Vice President Austin@duhscommercial.com 619.269.6077 CA Lic. # 01888482






COMMERCIAL
BROKERAGE · INVESTMENT · DEVELOPMENT







COMMERCIAL
BROKERAGE · INVESTMENT · DEVELOPMENT

RENDERING



CONCEPTUAL PLAN



A - Social

Built Area: 5,502 SF Footprint: 2,751 SF Total Levels: 2 B - Work Loft

Bullt Area: 16,506 SF Footprint: 5,628 Storage Area: 5,628 SF

Total Levels: 3

C - Work Loft

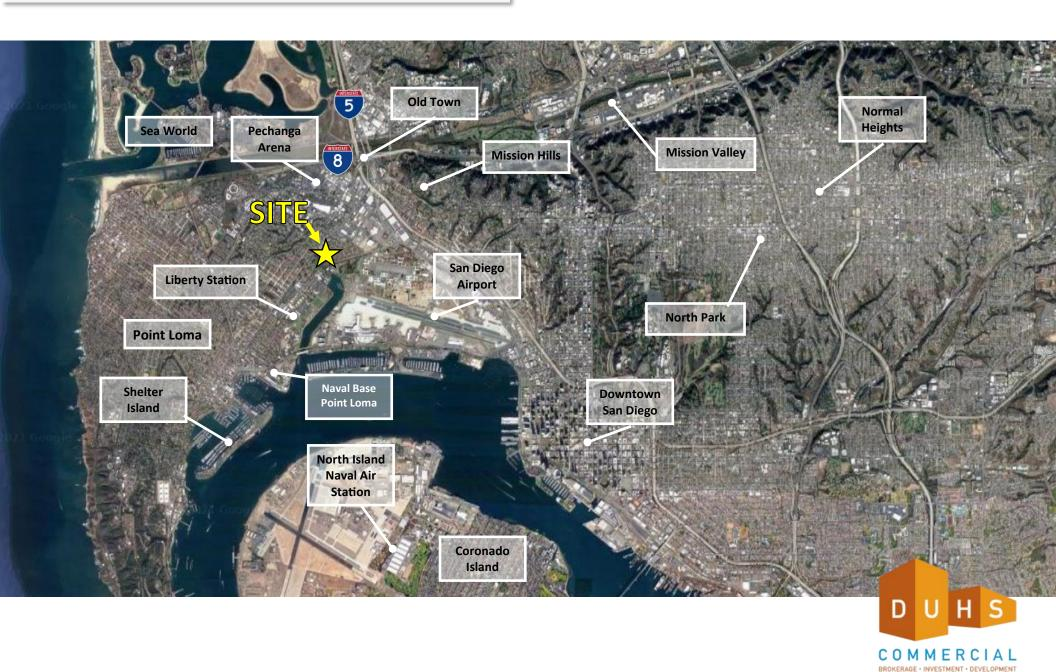
Built Area: 8,302 SF Footprint: 4,151 SF Total Levels: 2 D - Co-working

Bullt Area: 10,403 SF Footprint: 7,587 SF Total Levels: 2 Parking

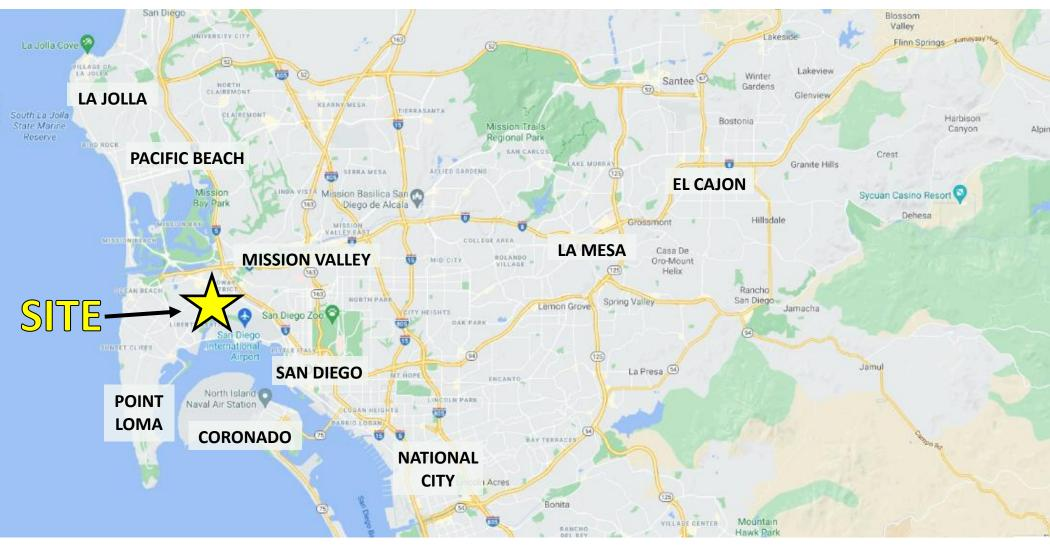
Area: 16,524 SF



AERIAL









PROPERTY INFORMATION

3045-3054 Rosecrans Street, San Diego, CA 92110

Jurisdiction:

City of San Diego

APN:

450-420-01-00

Acreage:

1.05 Acres

Existing Improvements:

Approx. 27,477 SF in Multiple Commercial Buildings

Zoning:

CN-1-6 (Commercial-Neighborhood)

Community:

Midway-Pacific Highway Community Plan

Overlay Zones:

Coastal

Proposed Use:

Retail, Residential, Live-Work, Mixed-Use, or Office

Max. Density:

1 Dwelling Unit per 800 SF of Lot Area

Max. Height:

30' (Coastal Overlay Zone)

Max F.A.R.:

1.0 | Residential Mixed Use - 1.2 Bonus for a Total of 2.2

School District:

San Diego Unified School District

Services:

Water/Sewer City of San Diego

Gas/Electricity SDG&E

Fire San Diego Fire-Rescue Department

Police San Diego Police Department



COMMERCIAL
BROKERAGE · INVESTMENT · DEVELOPMENT

DEMOGRAPHICS

3045-3054 Rosecrans Street, San Diego, CA 92110

	1 Mile	3 Mile	5 Mile
Population			- 100 Emp (85)
2021 Estimate	14,150	114,911	348,807
2026 Projection	14,240	116,118	354,456
Median Age	35.70	37.40	37.7
2021 Population By Race			
White	11,047 78.07%	96,490 88.51%	280,149 88.88%
Black	1,182 8.35%	5,298 14.61%	20,194 6.40%
Am. Indian & Alaskan	138 0.98%	1,030 0.90%	3,843 0.12%
Asian	906 6.40%	6,709 5.84%	27,680 8.78 %
Hawaiian & Pacific Island	73 0.52%	446 0.39%	1,508 0.47%
Other	805 5.69%	4,938 4.30%	15,434 4.89%
Population by Hispanic Origin	- 1 V	10 m	
Non-Hispanic Origin	11,154 78.83%	96,122 83.65%	270,622 77.58%
Hispanic Origin	2,996 21.17%	18,789 16.35%	78,185 22.41%
Households	1 2 2000		
2021 Estimate	5,829	50,588	161,663
2026 Projection	5,852	51,040	164,084
2010 Census	13,560	107,445	315,165
2021 Average Household Size	2.3	2	2
2021 Avg Household Income	\$107,732	\$119,126	\$109,903
2021 Occupied Housing			
Owner Occupied	4,178 23.99%	17,994 43.03%	54,011 45.79%
Renter Occupied	13,240 76.01%	23,828 56.97%	63,940 54.21%
2020 Median Home Value	\$856,789	\$858,512	\$797,200





